

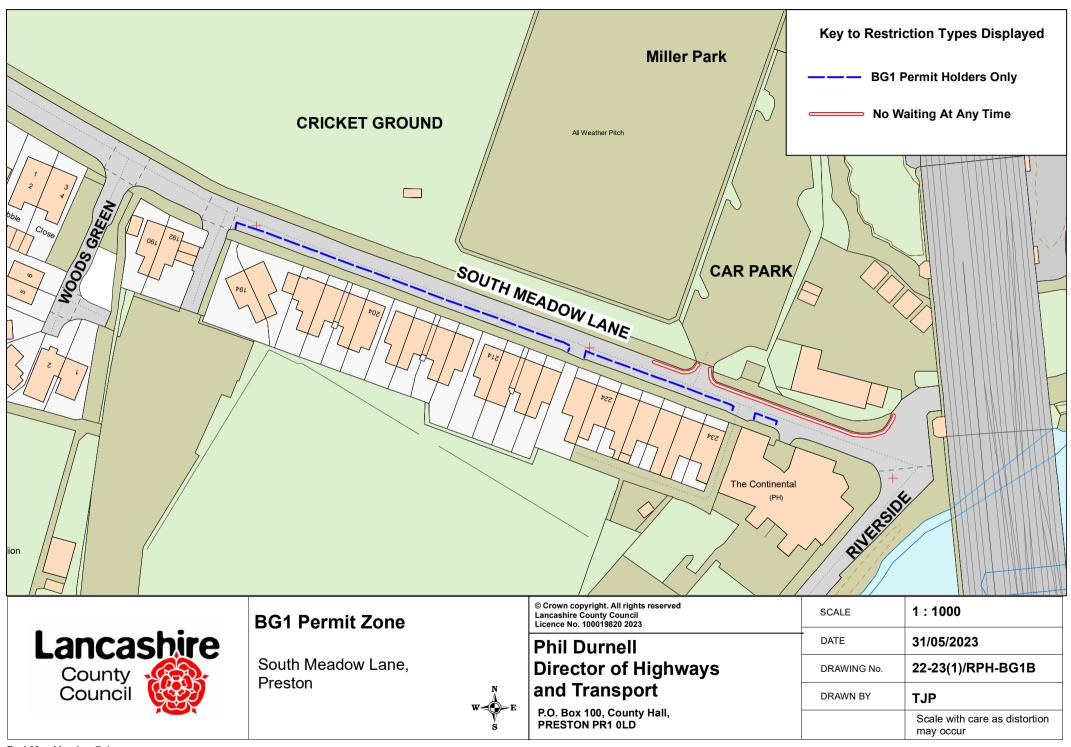


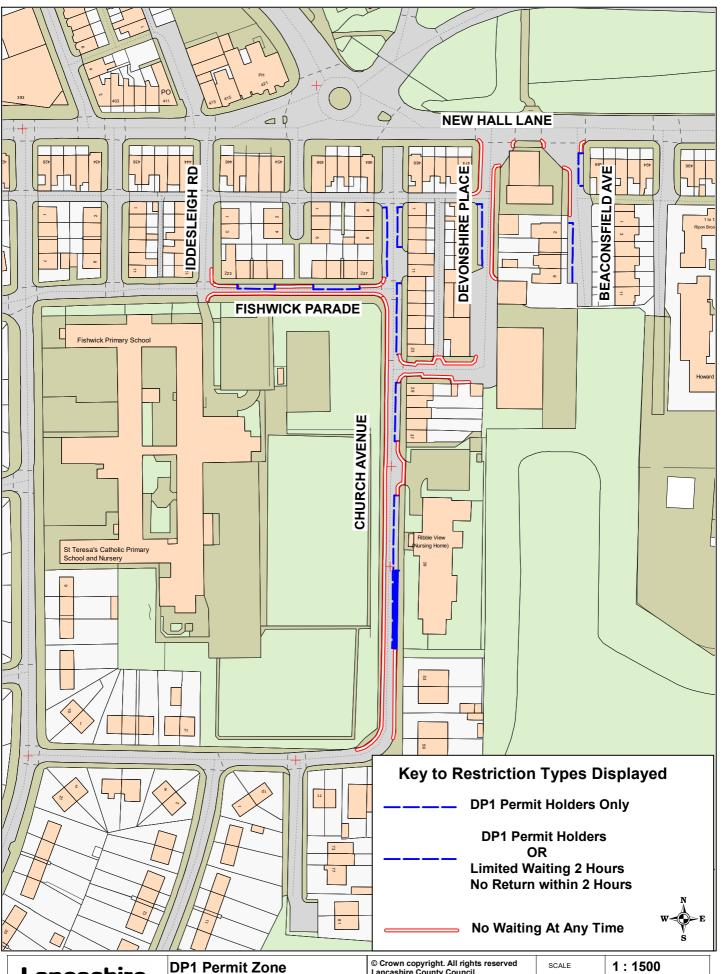
BG1A Permit Zone

Grafton Street, Hind Street and Lauderdale Street, Preston



© Crown copyright. All rights reserved Lancashire County Council Licence No. 100019820 2023 Phil Durnell Director of Highways and Transport P.O. Box 100, County Hall, PRESTON PR1 0LD	SCALE	1:1000
	DATE	31/05/2023
	DRAWING No.	22-23(1)/RPH-BG1A
	DRAWN BY	TJP
		Scale with care as

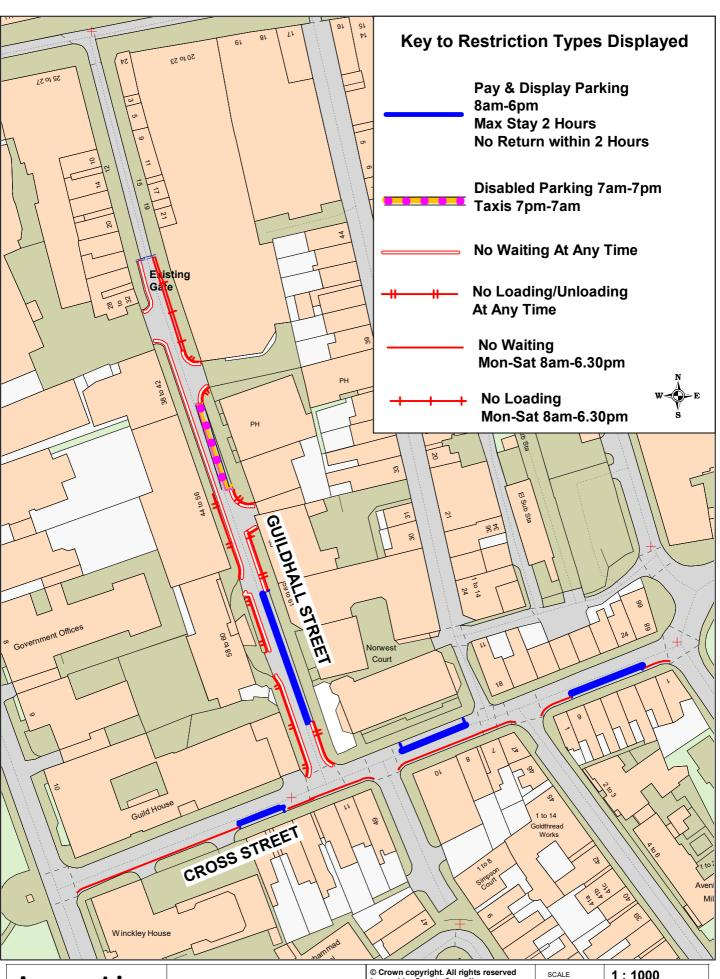






Devonshire Place, Church Ave, Fishwick Parade, Beaconsfield Ave, Iddesleigh Rd, Preston

© Crown copyright. All rights reserved Lancashire County Council Licence No. 100019820 2023 Phil Durnell Director of Highways and Transport	SCALE	1:1500	
	DATE	31/05/2023	
	DRAWING No.	22-23(1)/RPH-DP1	
	DRAWN BY	TJP	
	P.O. Box 100, County Hall, PRESTON PR1 0LD		Scale with care as distortion may occur





Cross Street and Guildhall Street, Preston © Crown copyright. All rights reserved Lancashire County Council Licence No. 100019820 2023

Phil Durnell
Director of Highways and Transport
P.O. Box 100, County Hall, PRESTON PR1 0LD

DIRECTOR OF THE MEMORY AND ADDRAWING NO. 22-23(1)/RPH-P&D-ADRAWING NO. 22-23(1)/RPH-P&D-ADR





St Mark's Area

Bromley Street, Cheviot Street, Maddy Street, Spa Street, St Mark's Road, West View Terrace, and Wellington Street, Preston



© Crown copyright. All rights reserved Lancashire County Council Licence No. 100019820 2023

Phil Durnell Director of Highways and Transport

P.O. Box 100, County Hall, PRESTON PR1 0LD

SCALE	1:2000
DATE	30/05/2023
DRAWING No.	22-23(1)/RPH-SM1(A)
DRAWN BY	TJP
	Scale with care as distortion may occur