

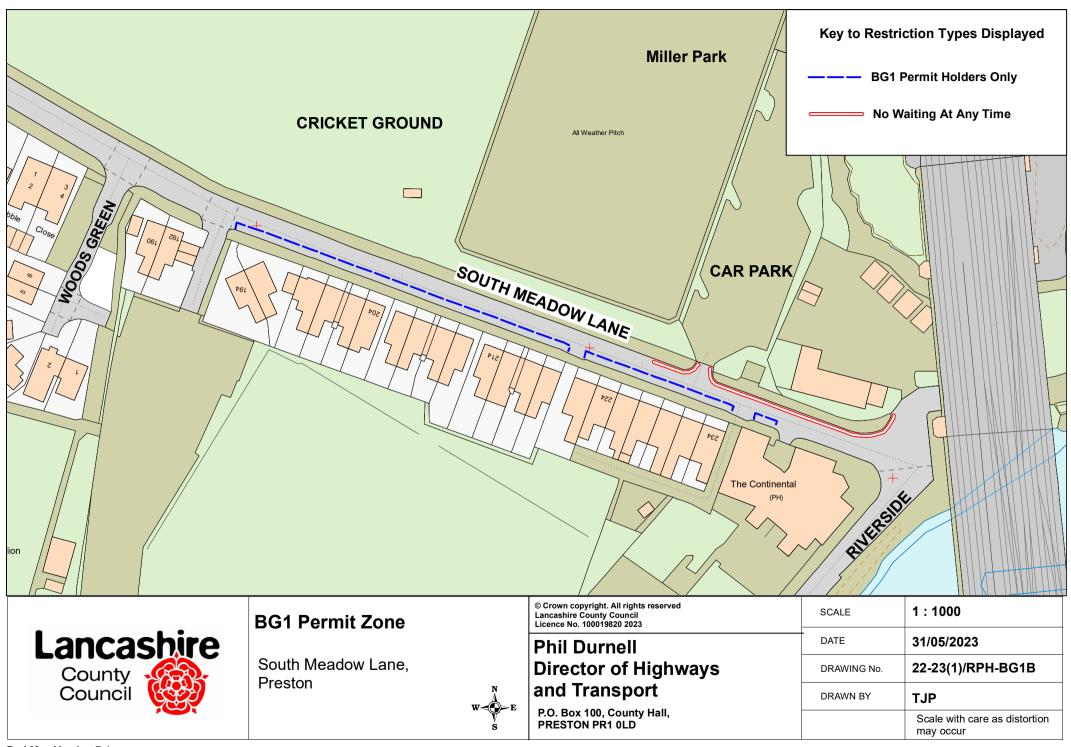


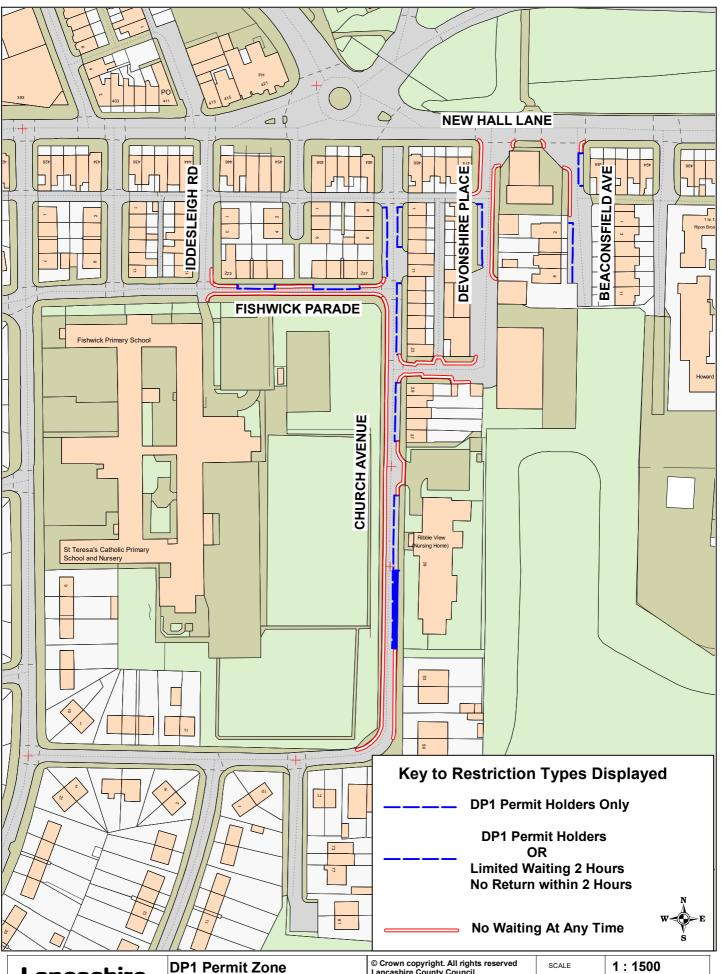
BG1A Permit Zone

Grafton Street, Hind Street and Lauderdale Street, Preston



© Crown copyright. All rights reserved Lancashire County Council	SCALE	1:1000
Licence No. 100019820 2023	DATE	31/05/2023
Phil Durnell Director of Highways and Transport	DRAWING No.	22-23(1)/RPH-BG1A
	DRAWN BY	TJP
P.O. Box 100, County Hall, PRESTON PR1 0LD		Scale with care as

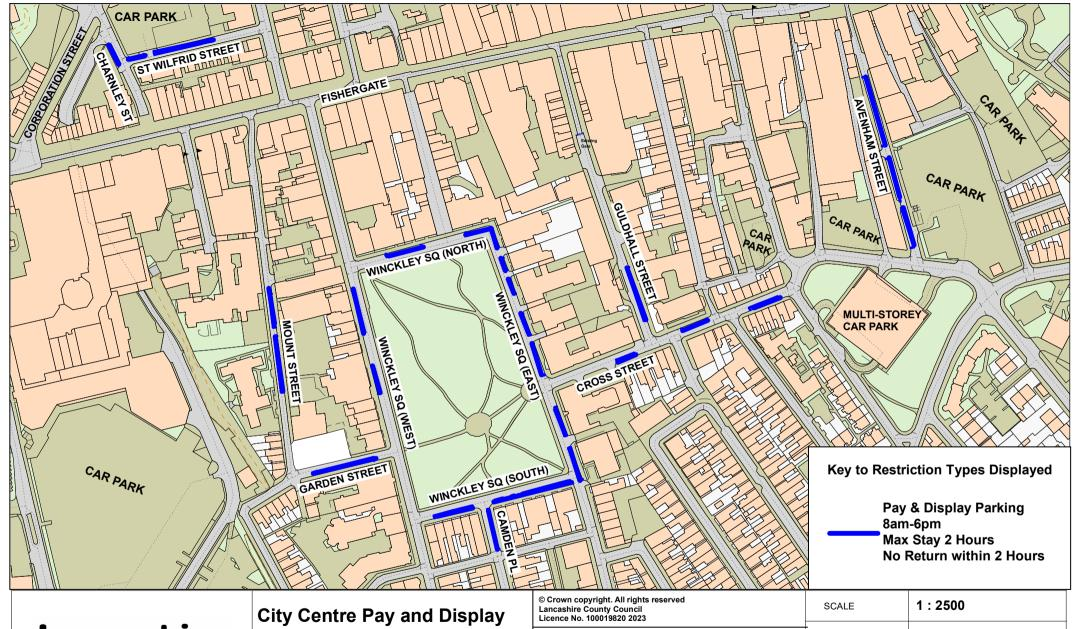






Devonshire Place, Church Ave, Fishwick Parade, Beaconsfield Ave, Iddesleigh Rd, Preston

	© Crown copyright. All rights reserved Lancashire County Council	SCALE	1:1500
ŀ	Licence No. 100019820 2023	DATE	31/05/2023
Phil Durnell Director of Highways	DRAWING No.	22-23(1)/RPH-DP1	
	and Transport	DRAWN BY	TJP
	P.O. Box 100, County Hall, PRESTON PR1 0LD		Scale with care as distortion may occur





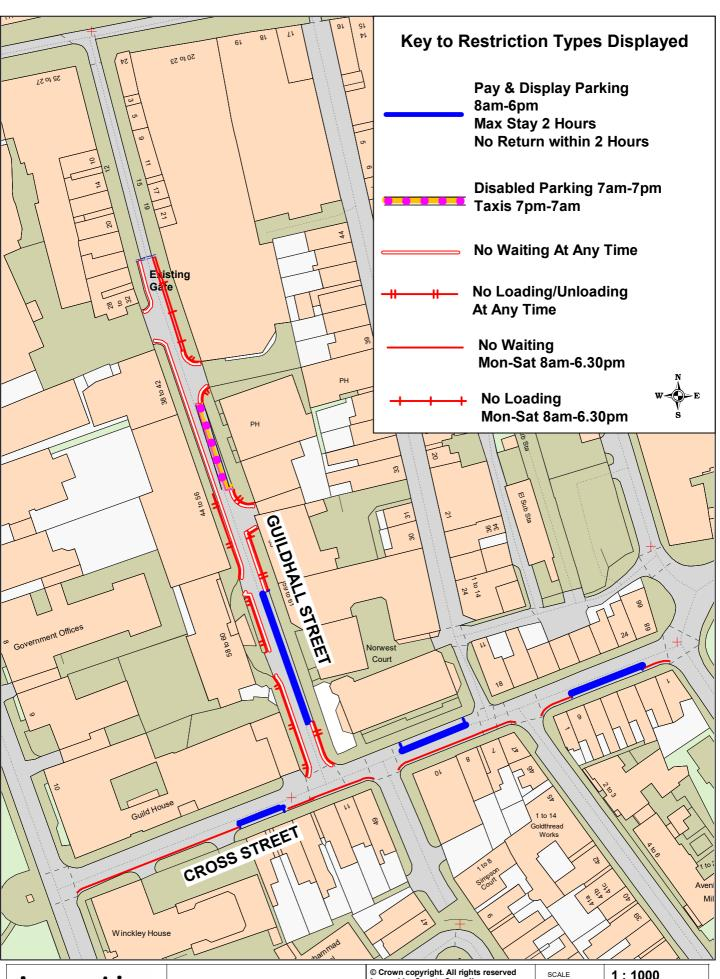
Avenham Street, Camden Place, Chanley Street, Cross Street, Garden Street, Guildhall Street, Mount Street, St Wilfrid Street and Winckley Square, Preston



Phil Durnell Director of Highways and Transport

P.O. Box 100, County Hall, PRESTON PR1 0LD

SCALE 1:2500	
DATE 05/06/2023	
DRAWING No. 22-23(1)/RPH-P&D-	4
DRAWN BY TJP	
Scale with care as distort may occur	ion





Cross Street and Guildhall Street, Preston © Crown copyright. All rights reserved Lancashire County Council Licence No. 100019820 2023

Phil Durnell
Director of Highways and Transport
P.O. Box 100, County Hall, PRESTON PR1 0LD

DIRECTOR OF THE MEMORY AND ADDRAWING NO. 22-23(1)/RPH-P&D-A DRAWN BY

TJP
Scale with care as distortion may occur