Lancashire Minerals & Waste Local Plan

Monitoring Report

April 2022

Table of Contents

| Introduction | 4 |
|---|------|
| The Implementation of the Local Development Scheme | 5 |
| Implementation of Minerals Policies - Limestone | 6 |
| Policy – CS3 - Provision will be made for the extraction of 57.8 million tonnes of limestone in the Joint Plan Area between 2001-2021 | 6 |
| Planning permissions granted during plan period | 6 |
| Policy – CS3 - Provide 10 Year Landbank | 6 |
| Implementation of Minerals Policies - Gritstone | 7 |
| Policy – CS3 - Provision will be made for the extraction of 38.1 million tonnes of gritstone in the Joint Plan Area between 2001-2021 | 7 |
| Planning permission granted during plan period | 7 |
| Policy – CS3 - Provide 10 Year Landbank | 7 |
| Implementation of Minerals Policies - Sand and Gravel | 8 |
| Policy – CS3 - Provision will be made for the extraction of 10.8 million tonnes of sar and gravel in the Joint Plan Area between 2001-2021 | |
| Planning permission granted during plan period | 8 |
| Policy – CS3 - Provide 7 Year Landbank | 8 |
| Implementation of Minerals Policies - other | 9 |
| Policy – CS3 - Production in Excess of 25% Triggers Review of Aggregate Apportionments | 9 |
| Policy – CS3 - Building stone, Brick shale. Limestone for Cement manufacture | 9 |
| Policy – CS1 - Mineral Safeguarding Areas | 9 |
| Implementation of Waste Policies - Landfill | . 10 |
| Policy – CS7 - Provision will be made, as necessary, for the predicted total landfill capacity requirements for non-hazardous waste. | . 10 |
| Planning permission granted during plan period | 10 |
| Implementation of Waste Policies - Built Waste Management Facilities | 11 |
| Policy – CS8 - Provision will be made for sufficient new waste management facilitie to meet predicted waste capacity requirements | |
| Planning permission granted during plan period | 11 |
| Planning Policy Review | 14 |
| Local Plan | 14 |
| Statement of Community Involvement | 15 |
| Implementation of the Duty to Cooperate | 16 |

| Appendix 1 Waste Planning Permissions Granted | 21 |
|--|----|
| 2009 Planning Permissions (1/4/2009 - 31/3/2010) | 21 |
| 2010 Planning Permissions | 22 |
| 2011 Planning Permissions | 23 |
| 2012 Planning Permissions | 24 |
| 2013 Planning Permissions | 26 |
| 2014 Planning Permissions | 27 |
| 2015 Planning Permissions | 29 |
| 2016 Planning Permissions | 30 |
| 2017 Planning Permissions | 32 |
| 2018 Planning Permissions | 33 |
| 2019 Planning Permissions | 34 |
| 2020 Planning Permissions | 36 |
| 2021 Planning Permissions | 37 |
| Appendix 2: Minerals Planning Applications | 38 |

Introduction

The production of a monitoring report is seen as the principal mechanism for assessing the performance of the Local Plan and its effects. This reflects the Government's 'plan, monitor, manage' approach to policy formulation.

Section 35 of the Planning and Compulsory Purchase Act (2004) requires every local planning authority to produce a monitoring report containing information on the implementation of the local development scheme, and the extent to which the policies set out in the local plan are being achieved.

Further detailed information on minerals and waste production and management, together with projections and scenarios, is available in the annual Local Aggregate Assessment and Local Waste Assessment.

The Implementation of the Local Development Scheme

The timetable and key milestones for preparing the Local Plan are set out in the Local Development Scheme 2014-2020 (2018). It sets out a comprehensive list of the documents to be prepared and a timetable for preparing each document. Progress during the monitoring period is reported below.

| Stage in Local Plan Review | Timetable in Development Scheme 2014-18 | Actual progress | Comment |
|-------------------------------|---|-----------------------------|----------------------------------|
| Scoping consultation | November-December 2014 | November 2014 | Completed on schedule |
| Pre-submission consultation | September-December 2018 | September- December 2018 | Completed on schedule |
| Submission | April 2019 | - | Likely rescheduled to 2023 |

As can be seen, the timetable in the Local Development Scheme is out of date. Notwithstanding the delays, there is also a need for an additional consultation stage prior to submission to allow for consultation on additional changes arising from comments submitted during the previous consultation stage. It is our intention to publish a revised Local Development Scheme identifying an updated timetable for consultations to include an additional pre-submission consultation to take place in late 2022.

Implementation of Minerals Policies - Limestone

Policy – CS3 - Provision will be made for the extraction of 57.8 million tonnes of limestone in the Joint Plan Area between 2001-2021

| | Million Tonnes (mt) |
|--------------------------------------|---------------------|
| Core Strategy estimate of annual | 2.75 |
| demand | |
| Core Strategy Apportionment 2001- | 57.8 |
| 2021 | |
| Production and sales 2001-2020 | 44.85 |
| Permitted reserves at end of 2020 | 45.49 |
| Therefore, additional to be released | 0 (32.54mt surplus) |
| by 2021 (apportionment minus | |
| production minus reserves) | |

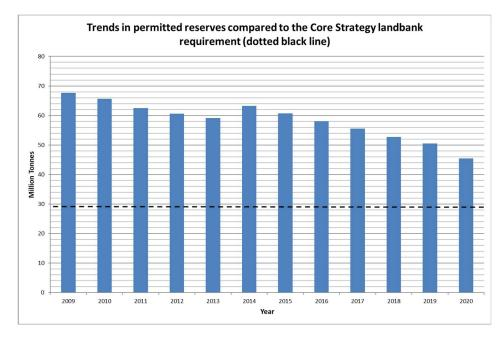
The 10 year average of production and sales (2.02mt), and the 3 year average of production and sales (2.35mt), described in the latest Local Aggregate Assessment, are key indicators in assessing the continued validity of the Core Strategy policies. Both are below the Core Strategy estimate of annual demand, indicating that the Core Strategy slightly overestimates demand.

Planning permissions granted during plan period

No planning permissions have been granted for the release of limestone for aggregate purposes during the plan period.

Policy – CS3 - Provide 10 Year Landbank

These reserves can be expressed as 'landbanks' of minerals, representing the length of time they can be expected to last at estimated rates of use. Based on the 3 year average of production and sales contained in the latest Local Aggregate Assessment this permitted reserve represents a **19 year landbank**; well above the land bank of at least 10 years described in National Policy.



Implementation of Minerals Policies - Gritstone

Policy – CS3 - Provision will be made for the extraction of 38.1 million tonnes of gritstone in the Joint Plan Area between 2001-2021

| | Million Tonnes |
|--|------------------------|
| Core Strategy estimate of annual demand | 1.81 |
| Core Strategy Apportionment 2001-2021 | 38.1 |
| Production and sales 2001-2020 | 22.84 |
| Permitted reserves at end of 2020 | 74 |
| Therefore, additional to be released by 2021 (apportionment minus production | 0 (58.74mt surplus) |
| minus reserves) | • / |

The 10 years average of production and sales (1.01mt), and the 3 years average of production and sales (0.99mt), described in the latest Local Aggregate Assessment, are both below the Core Strategy estimate of annual demand, indicating that the Core Strategy significantly overestimates demand.

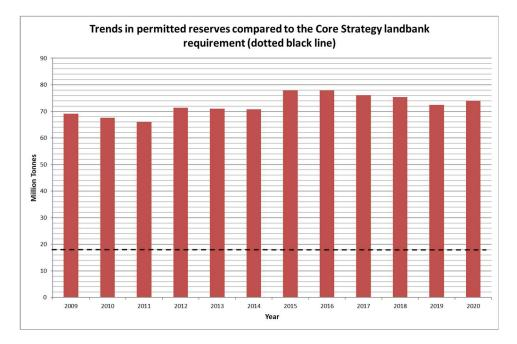
Planning permission granted during plan period

Extension at Brinscall Quarry for approx. 1.16 million tonnes to provide for a local need for building stone and aggregates (2015) Extensions at Whinney Hill for approx. 3.35 million tonnes to avoid sterilisation of reserves by existing permitted works (2010 and 2014)

Extension at Tong Farm for approx. 755,000 tonnes to provide for a local market need for construction materials (2011 and 2014) Extension at Tong Farm for approx. 1 million tonnes to provide for a local market need for construction materials (2020) Extension at Ellel Cragg Quarry approx. 1.76 million tonnes (2021) combined with shales for use in brick manufacture.

Policy – CS3 - Provide 10 Year Landbank

These reserves can be expressed as 'landbanks' of minerals, representing the length of time they can be expected to last at estimated rates of use. Based on the 10 year average of production and sales contained in the latest Local Aggregate Assessment this permitted reserve represents an **73 year landbank**; well above the land bank of at least 10 years described in National Policy



Implementation of Minerals Policies - Sand and Gravel

Policy – CS3 - Provision will be made for the extraction of 10.8 million tonnes of sand and gravel in the Joint Plan Area between 2001-2021

| | Million Tonnes |
|-----------------------------------|--------------------|
| Core Strategy estimate of annual | 0.5 |
| demand | |
| Core Strategy Apportionment | 10.8 |
| 2001-2021 | |
| Production and sales 2001-2020 | 8.2 (9.1 including |
| | marine) |
| Permitted reserves at end of 2020 | 4.8 |
| Therefore, additional to be | 0 (2.2 surplus) |
| released by 2021 (apportionment | |
| minus production minus reserves) | |

The 10 years average of production and sales (0.42mt), and the 3 years average of production and sales (0.38mt), are described in the latest Local Aggregate Assessment, are both around the Core Strategy estimate of demand.

Planning permission granted during plan period

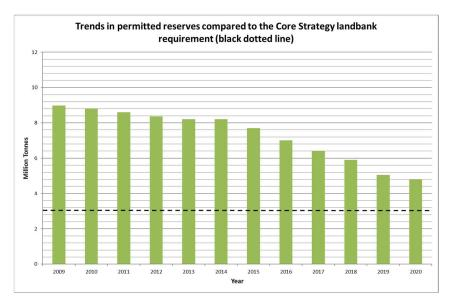
Extension at Sandons Farm for approx. 100,000 tonnes to avoid sterilisation of reserves by existing permitted works (2015) and approx. 103,000 tonnes with associated time extension to 2020 (2017). This will be followed by infilling with inert waste (75,000m³) for restoration purposes.

Extension at Bradleys Sandpit for approx. 700,000 tonnes to provide for short term need (2009).

Time extensions to Lydiate Lane to 2020, and Lower Brockholes to 2017 (both 2016), and Sharples/Tarnacre to 2027 (2018) Extension at Clayton Hall for approximately 120,000 tonnes (2015).

Policy – CS3 - Provide 7 Year Landbank

These reserves can be expressed as 'landbanks' of minerals, representing the length of time they can be expected to last at estimated rates of use. Based on the 10 year average of production and sales contained in the latest Local Aggregate Assessment this permitted reserve represents a **11 year landbank**; well above the land bank of at least 7 years described in National Policy.



Implementation of Minerals Policies - other

Policy – CS3 - Production in Excess of 25% Triggers Review of Aggregate Apportionments

No new information was available on recycled or secondary aggregate production. Existing data relating to capacity and sales of recycled aggregates are still not reliable, notwithstanding that considerable efforts have been made to address the issue.

Policy – CS3 - Building stone, Brick shale. Limestone for Cement manufacture

Existing data relating to capacity and sales is not available. National planning guidance published since the adoption of the Core Strategy only requires that landbanks for industrial minerals should be calculated when a new planning application is submitted.

Planning permission for a new release of limestone for cement manufacture through the deepening of Lanehead quarry was granted, for 10 million tonnes, in 2014 (s106 signed 2019). Time extension at Claughton Manor Brickworks to 2036. Extension at Tong Farm for approx. 0.27 million tonnes fire clay ancillary to the working of sandstone (2020)

Policy – CS1 - Mineral Safeguarding Areas

MSA's are reflected on the policy map of local planning authorities as they are adopted.

Implementation of Waste Policies - Landfill

Policy – CS7 - Provision will be made, as necessary, for the predicted total landfill capacity requirements for non-hazardous waste.

The Core Strategy predicts that sufficient landfill capacity is available to meet needs during the plan period.

| Landfilled Type | Remaining Capacity @ end of 2020 (,000m ³) | Core Strategy Estimated Demand 2013-2021 | Therefore, additional to be released by 2021 |
|--------------------|---|--|---|
| Hazardous | 1,862 | - | - |
| Non | 10,204++ | 4,481 | - |
| Hazardous* | | | |
| Inert ^t | 1,757 | - | - |

* Some non-hazardous sites can accept some Stable Non-Reactive Hazardous Wastes (SNRHW) (principally asbestos) into a dedicated cell, but this is a small part of the overall capacity of the site.

^t There are also numerous sites operating under exemptions, or as part of wider permits, that also accept inert waste for disposal to land.

++ Not including 6 million tonnes capacity at Whinney Hill that has permission but where the void has not been excavated yet.

Planning permission granted during plan period

Time extension to 2035 at Clifton Marsh (2015).

Extension (as a nationally significant infrastructure project) at Whitemoss Hazardous Landfill site for 150,000 tonnes per year (2015).

Time extension to 2028 at Woods Waste (2018), also changing a majority of the capacity from non-hazardous to inert.

Whinney Hill Landfill site (the Global Scheme), planning permission granted, outstanding S106 agreement for 3.3 million tonnes (2015).

Extension at Tong Farm for approx. 0.5 million m^3 for inert (2020) Extension At Ellel Quarry for approx. 0.88 million m^3 for inert (2021)

Implementation of Waste Policies - Built Waste Management Facilities

Policy – CS8 - Provision will be made for sufficient new waste management facilities to meet predicted waste capacity requirements

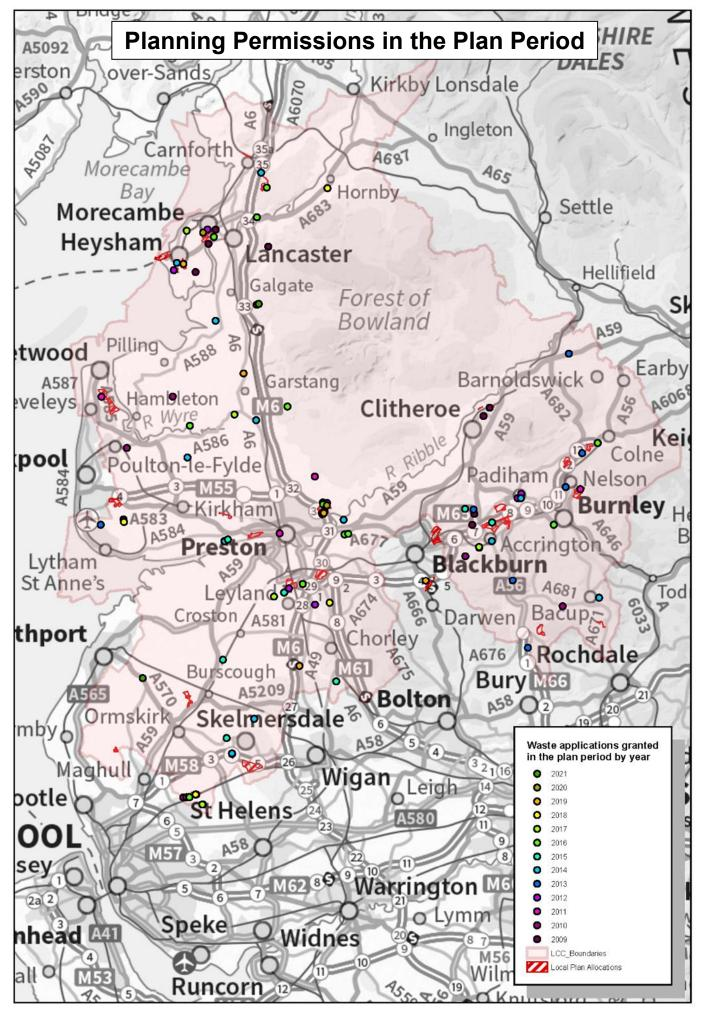
The table below describes the new waste management capacity granted planning permission between 1 April 2009 and 31 March

2022. The majority related to changes of use from existing industrial or agricultural uses to waste management.

Planning permission granted during plan period

| | Tonnes per year permitted | | | | | | | | | | | | | | |
|--------------------------------------|---------------------------|---------|--------|---------|-------|--------|-------|--------|---------|------|-----------|------|------|--------|-----------|
| Waste facility type | 2009 | 2010 | 2011 | 2012 | 2013 | 2014 | 2015 | 2016 | 2017 | 2018 | 2019 | 2020 | 2021 | 2022 | Total |
| General waste transfer and recycling | 283,000 | 100,000 | 75,000 | 221,000 | 5,000 | | | 19,000 | 147,295 | | | | | 15,000 | 865,295 |
| End of life vehicle | 5,500 | 3,000 | | 215,000 | 200 | 76,000 | 300 | 150 | 150 | | | | | | 300,000 |
| Metal recycling | | | 1,200 | | 3,000 | | 3,000 | | | | 500 | | | | 7,700 |
| Incineration / Energy from Waste | | | | | | | | | | | 1,225,000 | | | | 1,225,000 |

| Plastic recycling | | | 200,000 | | | | 10,000 | | | | | | 210,000 |
|---|---------|---------|---------|---------|--------|---------|--------|---------|--------|---------|--------|--|-----------|
| Inert waste transfer and recycling | 130,000 | | 500,000 | 75,000 | 75,000 | 220,000 | 75,000 | 78,000 | 75,000 | 100,000 | 75,000 | | 1,403,000 |
| Anaerobic digestion | | | | | 56,000 | 41,000 | | 24 | 7,000 | | | | 104,024 |
| Windrow composting | | 10,000 | | 130,000 | | 150,000 | | 345,000 | 35,000 | | | | 670,000 |
| Waste electrical and electronic equipment | | 425,000 | | | | | | | | | 25,000 | | 450,000 |



Planning Policy Review

Paragraph 10a of the Town and Country Planning (Local Planning) Regulations 2012 requires that Local Planning Authorities must complete a review of their local plan and statement of community involvement within every 5 years. The purpose of this review, as set out in the National Planning Practice Guidance (Paragraph: 064 Reference ID: 61-064-20190315), is to determine whether the policies or plan as a whole remain effective, or need to be updated. This process will include a consideration of any changes to social/economic/environmental priorities, national policy or regulations, and local circumstances (in particular as set out in the local aggregate assessment and local waste assessment).

Local Plan

A review of the local plan is ongoing.

| Priorities | National policy or regulation | Local circumstances |
|--|--|--|
| IPPC 6 th assessment report into climate change identifies clear link between human | CCC 6th Carbon Budget identifies specific areas in the waste management industry | Most sand quarries near end of operational life |
| activities and climate change, and sets out urgent need for change | that need action | |
| Covid-19 economic impact and Government recovery programme. | National Planning Policy Framework revised (2018, 2021), 2022 changes anticipated. | 3 significant energy from waste planning permissions granted in plan area. |
| Government setting into law net-zero carbon target. | National Waste Strategy Our Waste Our Resource revised | Euxton sand quarry still not operational (at 2020). |
| Government moratorium on fracking for shale gas | Clean Growth Strategy published | Proportion of gritstone reserve held in 1 quarry still large. |
| Waste import/export bans introduced by China and other international markets | Clean Air Strategy published | Work at St Annes Foreshore sand quarry suspended (at 2021) |
| | National Planning Policy for Waste revised | Whilst policy is still effective with reference |
| | 25 Year Environment Plan published | to up to date information, the estimates of |
| | Growing the Bio-economy published | need set out in policy need updating. |
| | Environment Act biodiversity net gain | |
| | published | |

Statement of Community Involvement

Adopted in 2017. Minor changes identified in development management section, to be updated 2022.

| Priorities | National policy or regulation | Local circumstances |
|--|-------------------------------|---|
| No significant changes relevant to the contents of the SCI | | The Covid-19 emergency measures have in large part been withdrawn, so no change is necessary to the SCI. Updates to development management section have been identified, to be consulted and updated 2022. |

Implementation of the Duty to Cooperate

| Mechanism | Date | Organisation | Issue | Outcome |
|-----------|------------|--|---|---|
| Email | 03/04/2014 | North West and export/import minerals planning authorities | Circulate Local Aggregate Assessment for comment | No response |
| Email | 20/05/2014 | NWWN | Reported on the commencement of the local plan review, inviting comments | No comments |
| Meeting | 11/07/2014 | Merseyside Environmental Advisory Service | Discussed need to include minerals and waste movements within local plan review | No comments |
| Meeting | 09/10/2014 | Lancaster City Council | Mineral safeguarding areas | City Council to include MSAs in site appraisal process |
| Email | 30/10/2014 | Greater Manchester and Merseyside | Local Aggregate Assessment consultation | Respond to LAA about local projected demand based on significant levels of importation |
| Email | 04/11/2014 | Export/Import minerals planning authorities | Local Aggregate Assessment | No take up |
| Email | 07/112014 | Statutory and Neighbour and other affected | Local Plan Review – minerals and waste movements | No take up |
| Meeting | 10/12/2014 | Aggregate Working Party | Regional minerals planning update | No comments |
| Meeting | 21/01/2015 | Fylde Coast Planning Authorities | Shale gas update | No comments |
| Meeting | 27/01/2015 | North West Waste Network | Regional waste planning update | No comments |
| Meeting | 29/01/2015 | NuLeAF | Low level nuclear waste update | Draft Plan to continue to address LLW explicitly |
| Email | 30/01/2015 | Aggregate Working Party | Respond to AMR/LAA report | |
| Email | 22/05/2015 | GMGU | Fletcher Bank, contribution to Manchester need | Fletcher Bank continues to be in GM survey. Draft plan to include reference to Fletcher |

| | | | | Bank contribution to GM needs. |
|------------|------------|---|--|---|
| Email | 02/07/2015 | Lancaster City Council | Coating plants and safeguarding in the City Council Local Plan | Lancaster updated on our emerging approach, and the need for them to be mindful of minerals operations when considering land allocations |
| Meeting | | North West Development Plan Officers Group | Mineral safeguarding update | District councils to include mineral safeguarding areas on their policy maps |
| Phone call | 29/02/2016 | Burnley Borough Council and NLP | Employment land allocations and waste needs | |
| Meeting | 14/03/2016 | Aggregate Working Party | Regional minerals planning | No comments |
| Meeting | 21/04/2016 | Rossendale Borough Council | MSA and housing allocations, coating plant safeguarding, employment land and waste | LCC to share MSA guidance, RBC to include MSA in site assessments, RBC to share employment methodology |
| Meeting | 20/10/2016 | Lancaster CC | Lancaster Local Plan and conformity with minerals policies | No comments |
| Meeting | 20/12/2016 | Aggregate Working Party | Regional minerals planning | No comments |
| Email | 15/02/2017 | Aggregate Working Party and functionally linked authorities | Invitation to comment on draft Local Aggregate Assessment | Some comments received, logged, and minor changes made to the LAA |
| Email | 27/02/2017 | Lancaster CC | Coating plant safeguarding in the Local Plan | Lancaster CC updated on the emerging draft policy |
| Meeting | 15/06/2017 | Rossendale Borough Council | Mineral safeguarding areas and housing allocations | Rossendale updated on the emerging policies of the minerals and waste plan regarding coating and batching plant safeguarding, and guidance provided on addressing and documenting |

| | | | | MSAs as part of the site appraisal process. |
|---------|------------|--|--|---|
| Meeting | 22/06/2017 | West Lancashire District Council | General. Use of district industrial land allocations in waste local plan policies | Minuted. West Lancashire are comfortable with the approach |
| Meeting | 28/06/2017 | Aggregate Working Party | General | Industry express concerns about mineral sterilisation, and development in proximity to coating and batching plant. |
| Email | 14/08/2017 | Wyre Borough Council | Query about growth rates used | None |
| Meeting | 16/10/2017 | Aggregate Working Party | General. Approval of Joint Lancashire Minerals and Waste Local Aggregate Assessment | Minuted. Approved |
| Email | 12/04/2018 | AWP and linked authorities | Comments on LAA | No changes |
| Meeting | 08/06/2018 | Rossendale BC | Minuted D2C - waste on employment sites, MSA, district doesn't need to address m or w in infrastructure plan | No changes. ok with approach both ways |
| Meeting | 11/07/2018 | Rossendale BC | Minuted - MSA Coal | No changes |
| Meeting | 09/06/2018 | AWP | LAA | Change to projections in LAA to better reflect projected economic growth |
| Meeting | 12/06/2018 | NWWN meeting | landfill capacities etc | Prepare MoU, plan for net self sufficiency, plan policy positive for new landfill |
| Email | 12/10/2018 | Publication invitation email | Invited to submit strategic issues | Consultation responses, no formal duty to cooperate requests |
| Meeting | 22/11/2018 | AWP | minuted | ratify LAA |
| Meeting | 15/11/2018 | Presentation to Lancashire Waste Partnership | minuted | No comments |
| Meeting | 05/03/2019 | Lancaster CC local plan minerals and waste meeting | South Carnforth, Heysham Port, MSA, SoCG | draft SoCG for Lancaster CC local plan |

| Email | 12/04/2019 | GM Merseyside and Warrington LAA | GM LAA consultation | Submit comment on insufficient assessment of demand |
|---------|------------|--|---|---|
| Meeting | 23/04/2019 | West Lancashire Borough Council D2C | Discuss representations received during consultation | LCC agreed to look at some changes to reflect comments |
| Meeting | 20191016 | AWP | Minuted. Std agenda. MSA and proximal sterilisation. Lancaster inquiry. | LAA revisions and ratification. |
| Email | 20200325 | Cheshire East LAA | Comment on lack of quantification of shortfall. | |
| Meeting | 20200520 | AWP | Minuted. Warrington SoCG | |
| Email | 20200703 | GM Merseyside and Warrington LAA | Comment on inadequacy of assessment of demand | |
| Meeting | 20201105 | AWP | minuted. LAA of CE issues reiterated. LAA of GMetc issues discussed | |
| Meeting | 20201207 | Crown Estate NWMPAs | minuted | potential for and issues around marine dredged discussed |
| Meeting | 20210107 | NWWN meeting | minuted | further work needed on joint position of information on landfill and EfW capacity |
| Meeting | 20210629 | AWP | minuted | |
| Meeting | 20210708 | NWWN meeting | minuted | |
| Meeting | 20210720 | Pendle D2C meeting | minuted | some changes to draft Plan agreed to resolve issues |
| Meeting | 20210721 | Fylde D2C meeting | minuted | some changes to draft Plan agreed to resolve issues |
| Meeting | 20210727 | Wyre D2C meeting | minuted | some changes to draft Plan agreed to resolve issues |
| Meeting | 20210802 | Hyndburn D2C meeting | minuted | some changes to draft Plan agreed to resolve issues |
| Meeting | 20210803 | Rossendale D2C meeting | minuted | some changes to draft Plan agreed to resolve issues |

| Meeting | 20210802 | Central Lancashire D2C meeting | minuted | some changes to draft Plan agreed to resolve issues |
|---------|----------|--|---------|--|
| Meeting | 20210804 | Lancaster D2C meeting | minuted | some changes to draft Plan agreed to resolve issues |
| Meeting | 20210811 | Burnley D2C meeting | minuted | some changes to draft Plan agreed to resolve issues |
| Email | 20210830 | LAA consultation with neighbours and functionally linked authorities | | Minor changes to LAA |
| Meeting | 20211124 | NWAWP | Minuted | LAA ratified |
| Meeting | 20211126 | Ribble Valley D2C meeting | Minuted | some changes to draft Plan agreed to resolve issues |
| Meeting | 20220113 | NWAWP Marine Planning and Crown Estates | Minuted | |
| Meeting | 20220310 | NWAWP Marine Planning | Minuted | |

Appendix 1 Waste Planning Applications Granted

2009 Planning Permissions (1/4/2009 - 31/3/2010)

| Application Number | Location | Proposal | Capacity (Tonnes) |
|-----------------------|--|--|--|
| 01/07/1233 | Ellel Crag Quarry Lancaster | Retrospective Change Of Use of land to inert recycling facility erection of new building and ancillary parking in association with transfer station. | 70 |
| 05/09/0071 | Westby Landfill Site Annas Road Westby | Extension to existing transfer station building to allow the dry storage of baled paper card and plastic materials. | 120 |
| 01/09/0278 | Overton Playing Fields Off Lancaster Road Overton | Raising levels of the playing field by importation of inert waste | 10,000 |
| 01/09/0316 | Morecambe Metals Northgate White Lund Estate Morecambe | Change Of Use of existing garage for the storage and treatment of end of life vehicles. | 2,500 |
| 03/09/0369 | Hickeys Garage, Pendle Trading Estate, Clitheroe Road, Clitheroe | Change Of Use from light engineering plant depot to waste transfer station. | 75,000 |
| 01/09/0521 | 39a Lune Industrial Estate Lancaster | Storage, de-pollution and dismantling of end of life vehicles. | Dismantling 300-400 vehicles annually |
| 11/09/0215 | Unit 6 & 7 Holme Road Clayton Le Moors Accrington | Change Of Use from haulage yard and garage area To form extension to existing waste transfer station and change of use of existing storage area to allow the storage of processed waste. | 25,000 |
| 11/09/0226 | Unit D6-11 Junction 7 Business Park Blackburn Road Clayton Le Moors | Change Of Use from B2 (storage and manufacturing) to sui generis (waste treatment recycling facility) for the recycling of end of life tyres and wire from tyres and the transfer of waste plastic and the provision of two external storage silos and a cyclone. | 83,000 |
| 01/09/0639 | Leapers Wood Quarry Kellet Road Carnforth | Inert aggregate recycling facility. | 55,000 |
| 03/09/0633 | Miles Fox (Haulage) Ltd Salthill Industrial Est Lincoln Way Clitheroe | Change Of Use of building and part of depot to a waste transfer station. | 100,000 |
| 06/09/0550 | B5 Red Scar Industrial Estate Longridge Road Preston | Change Of Use to recycling facility including crushing and screening of aggregate waste material. | 75,000 |

2010 Planning Permissions 1/4/2010 - 31/3/2011)

| Location | Proposal | Capacity (Tonnes) |
|---|---|---|
| Waterbarn Mill Newchurch Road Stacksteads Bacup | Change Of Use from industrial thermoplastic recycling plant to waste transfer station. | 10,000 |
| Tong Farm Tong Lane Bacup | Retrospective application for mineral working and the importation of soil/subsoil for the purposes of restoration. | |
| Brookside Mill Brookside Street Oswaldtwistle | Change Of Use from b2 general industrial to vehicle depollution/recycling operation sui generis | 10 vehicles per week |
| Pd Logistics Pingwood Lane Kirkby | Retrospective application for change of use of existing timber storage use to allow storage of domestic recyclable material. | 25,000 |
| Lancashire Enterprise Business Park Centurion Way Leyland Pr26 6tz | Change Of Use from general industrial to waste transfer station. | 75,000 |
| Unit 31 Former Interbrew Unit Longridge Road Preston | Change Of Use of land and buildings from storage and distribution centre b8 to a waste recycling centre sui generis predominantly for the recycling and storage of ferrous and non ferrous metals waste electronic and electrical equipment and end of life vehicles. | 425,000 |
| 10 Beacon Road Poulton Business Park Poulton Le Fylde | Retrospective application for change of use of land and building from waste transfer station to an end of life Vehicle processing and recycling centre. | 2,500 |
| Iron House Farm Lancaster Road Out Rawcliffe | Retrospective application for change of use of land to form composting site. | 10,000 |
| | Waterbarn Mill Newchurch Road Stacksteads Bacup Tong Farm Tong Lane Bacup Brookside Mill Brookside Street Oswaldtwistle Pd Logistics Pingwood Lane Kirkby Lancashire Enterprise Business Park Centurion Way Leyland Pr26 6tz Unit 31 Former Interbrew Unit Longridge Road Preston 10 Beacon Road Poulton Business Park Poulton Le Fylde Iron House Farm Lancaster Road Out | Waterbarn Mill Newchurch Road Stacksteads BacupChange Of Use from industrial thermoplastic recycling plant to waste transfer station.Tong Farm Tong Lane BacupRetrospective application for mineral working and the importation of soil/subsoil for the purposes of restoration.Brookside Mill Brookside Street OswaldtwistleChange Of Use from b2 general industrial to vehicle depollution/recycling operation sui generisPd Logistics Pingwood Lane KirkbyRetrospective application for change of use of existing timber storage use to allow storage of domestic recyclable material.Lancashire Enterprise Business Park Centurion Way Leyland Pr26 6tzChange Of Use from general industrial to waste transfer station.Unit 31 Former Interbrew Unit Longridge Road PrestonChange Of Use of land and buildings from storage and distribution centre b8 to a waste recycling centre sui generis predominantly for the recycling and storage of ferrous and non ferrous metals waste electronic and electrical equipment and end of life vehicles.10 Beacon Road Poulton Business Park Poulton Le FyldeRetrospective application for change of use of land and building from waste transfer station to an end of life Vehicle processing and recycling centre.Iron House Farm Lancaster Road OutRetrospective application for change of use of land to form |

2011 Planning Permissions 1/4/2011 - 31/3/2012

| Application Number | Location | Proposal | Capacity (Tonnes) |
|-----------------------|---|---|----------------------|
| 12/10/0668 | Unit 2 Balderstone Lane Heasandford Industrial Estate, Burnley | Retention of part of unit 2 as a waste transfer station. | 30 |
| 08/11/0527 | Unit 2 Simonswood Industrial Estate Simonswood | Retrospective application for change of use to an inert recycling centre including processing area and access/haul roads. | 500,000 |
| 08/11/0324 | Viridor Gerrard Place Gillibrand Skelmersdale | L section installation and plastic storage bay. | 200,000 |
| 06/11/0842 | Guild Park Cumeragh Lane Whittingham | Retrospective application for the change of use of land and buildings for the purpose of importing sorting segregating bulking up and removal of Lancashire care NHS foundation trust waste. | 101 |
| 06/11/0559 | Croft Street Ashton Preston | Change Of Use from distribution warehouse to waste metal recycling. | 1,200 |
| 02/11/0184 | Unit 8, Burn Hall Industrial Estate, Venture Road Thornton-Cleveleys | Change Of Use from general industrial to waste transfer station for commercial waste including demolition and modification of existing buildings, erection of waste transfer building, materials recovery facility plant, and perimeter fencing. | 75,000 |

2012 Planning Permissions 1/4/2012 - 31/3/2013

| Application Number | Location | Proposal | Capacity (Tonnes) |
|-----------------------|--|---|----------------------|
| 12/12/0083 | 125 Park Road Padiham Burnley | Change Of Use of existing premises to a waste transfer station including partial demolition of the building to form a new access and erection of an open fronted sorting shed. | 75,000 |
| 12/12/0021 | Unit 3 Grove Mill Grove Lane Padiham | Retrospective application for use of existing industrial unit for a fully indoor depollution recycling and reconditioning of vehicles and parts facility. | 75,000 |
| 09/12/0868 | Clayton Hall Landfill Site Dawson Lane Whittle Le Woods | Extension to waste sorting and recycling centre building to connect with the existing waste transfer station. Increase in the roof height of the existing building to create continuity additional external water tanks electrical cabinets and the creation of additional car parking spaces. | 150,000 |
| 08/11/1283 | Unit 3/4 Simonswood Industrial Estate Off Stopgate Lane Simonswood Knowsley | Change Of Use from authorised treatment facility for end of life vehicles to processing and recycling of waste wood and virgin wood including shredding screening and storage of raw and processed materials and the siting of a 15m long weighbridge demountable offices and car parking facilities. | 140,000 |
| 07/12/0355 | Unit 12 Centurion Way Farington Leyland | Temporary household waste recycling centre until 31 December 2012. | |
| 06/12/0705 | Unit D6 Longridge Road Ribbleton Preston | Change Of Use from storage yard to silt waste dewatering facility the siting of two demountable units a toilet block one secure container eight tipping bays water separator one storage tank lighting and four car parking spaces. | 5,000 |
| 06/12/0463 | Roman Way Fulwood Preston | Change Of Use from car park to treatment plant (silt waste de-watering facility) including siting of one demountable units two parking spaces five tipping bays water separator two storage tanks gates and fencing. | 5,000 |
| 05/12/0246 | Clifton Marsh Landfill Site, Lytham Road, Clifton, Preston | Change Of Use to a mixed use for a wood shredding operation and for an open air window composting operation. | 130,000 |
| 01/12/0948 | Back Land Site, Heysham Business Park, Middleton, Morecambe | Retrospective application for the change of use to soil and aggregate recycling facility. | 75,000 |

| 01/12/0778 | Ken Allen Autowreckers, | Application for Change Of Use of gills auto engineers from auto repair business to | 80 |
|------------|-------------------------|--|----|
| | Northgate White Lund | scrap metal recycling facility and retrospective application for change of use of land | |
| | Industrial Estate, | to scrap car storage area. | |
| | Morecambe | | |

2013 Planning Permissions 1/4/2013 - 31/3/2014

| Application Number | Location | Proposal | Capacity (Tonnes) |
|-----------------------|--|--|----------------------|
| 14/13/0374 | Fletcher Bank Quarry, Manchester Road, Ramsbottom | Construction and operation of an anaerobic digestion plant including a main reception building, biogas holder, associated storage tanks, 2 CHP engines, standby flare, service yard, weighbridge and offices and water management lagoon. | 45,000 |
| 14/13/0178 | Unit 4 Hudhey Industrial Estate, Hudhey Road, Haslingden | Change Of Use from warehouse to waste tyre recycling centre. | 6,000 |
| 13/13/0109 | Riverside Mill, Charles Street/Reedyford Road, Nelson | Proposed recovery and exportation of construction materials from inert waste. | 75,000 |
| 12/13/0025 | Unit 4 Britannia Mill Ruskin Street Burnley | Change Of Use from general industrial to waste transfer station. | 5,200 |
| 11/13/0147 | Parkinson Sheet Metal, Unit 2 Charter Street, Accrington | Change Of Use from B2 to sui generis use for a vehicle depollution recycling operation. | 60 |
| 11/13/0050 | Yard (Formerly Uk Safe Storage), Heys Lane, Great Harwood | Change Of Use to vehicle depollution/recycling operation including erection of industrial building and provision of one office cabin and three storage containers. | 200 |
| 06/13/0173 | Rowan Scrap Metals Ltd, Rough Hey Industrial Estate, Ribbleton, Preston | Change Of Use of part of the site from scrap metal and vehicle decommissioning to inert and excavation waste transfer activity with treatment including retrospective permission for retention of concrete immovable sound barrier. | 75,000 |
| 05/13/0431 | Unit 2, Scafell Road, Queensway Industrial Estate, St Annes | Change Of Use from general industrial unit (B2) to metal recycling processing unit centre. | 3,000 |
| 03/13/0452 | Willcross Farm, Skipton Old Road, Gisburn | Demolition of farm buildings and construction of an anaerobic digester plant for the production of electricity from crops and livestock manures including one digester tank, a silage storage area, digestate lagoon and flare stack. | 11,000 |

2014 Planning Permissions 1/4/2014 - 31/3/2015

| Application Number | Location | Proposal | Capacity (Tonnes) |
|-----------------------|---|--|----------------------|
| LCC/2014/0153 | Former Garstang Household Waste Recycling Centre, Brockholes Way, Claughton, Catterall | Continued use of recycling centre including an additional 6 containers for use as staff welfare, storage, repair and resale of items and including the stationing of up to 5 HGVS. | 1,000 |
| LCC/2014/0120 | Clifton Marsh Landfill Site, Lytham Road, Clifton, Preston | Non compliance with conditions 5 and 8 of planning permission 05/13/0696 to extend the hours of working for composting and wood shredding operations and to increase the stockpile height of waste materials from 5m to 10m. | 170,000 |
| LCC/2014/0100 | Bezza House, Bezza Lane, Samlesbury | Importation and laying of subsoil and excavated material and topsoiling to fill in hollow and form lawned garden. | 990 |
| LCC/2014/0082 | Land Off Sydney Street, Accrington | Change of use from sui generis car dealership to sui generis vehicle parts sales and end of life vehicle centre with associated uses. | 75,000 |
| LCC/2014/0064 | Land West Of Tomlinson Road, Tomlinson Industrial Estate, Leyland | Change of use to inert waste transfer and storage, construction of a concrete track and loop for vehicles and plant manoeuvring, site office cabin, welfare cabin and weighbridge. | 75,000 |
| LCC/2014/0059 | Viridor Polymer And Recycling Facility, Gerrard Place, Gillibrand Industrial Estate, Skelmersdale | Erection of three polytunnels to store bailed plastics stored externally on the site. | 20,000 |
| LCC/2014/0055 | Tong Farm, Tong Lane, Bacup | Extension to quarry and restoration by means of infill with inert construction, demolition and excavation waste, the sorting, screening and export of recyclable material, the consolidation of existing permissions and the revision of approved working and restoration schemes. | 60,000 |
| LCC/2014/0043 | Back Lane Quarry, Nether Kellet, Carnforth | Change of use from quarry to area for recycling of road planings and road base. | 75,000 |
| LCC/2014/0003 | Tim Butler Plant Hire Ltd, Middleton Road, Middleton | Application for a lawful development certificate for the use of the site for the import, crushing, storage, recycling and distribution of inert materials including on site sales to the building supply trade, retention of crushing and screening machinery. | 70,000 |

| 12/13/0509 | Green Lane Mill, Stockbridge Road, Burnley | Retrospective application for change of use from B2 industrial to a vehicle recycling centre. | 625 |
|------------|--|---|---------|
| 08/13/0151 | Dalton Quarry, Lees Lane, Dalton | Variation of condition 10 of permission 08/09/0494 to allow exportation of 25,000 tonnes of sandstone per year for general sale. | 160,000 |
| 05/13/0777 | Gorst Farm, Lodge Lane, Elswick, Preston | Retrospective application for the retention of imported inert materials, partial infilling of pond, creation of a lake, formation of a new access and landscaping and extraction of sand. | 38,800 |
| 05/13/0696 | Clifton Marsh Landfill Site, Lytham Road, Clifton | Change of use of existing concrete pad to a combined use for open air windrow composting, wood shredding and road sweeping recycling. | 150,000 |
| 01/13/1092 | Hillam Lane Farm, Hillam Lane, Cockerham, Lancaster | Proposed additional ancillary buildings and plant and equipment as part of an approved anaerobic digestion plant. | 40,555 |

2015 Planning Permissions (1/4/2015 - 31/3/2016)

| Application Number | Location | Proposal | Capacity (Tonnes) |
|-----------------------|--|---|----------------------|
| LCC/2015/0103 | Whitemoss Horticultural, North Perimeter Road, Knowsley | Variation of condition 6 of planning permission ref 8/11/0528 to allow the importation of green wastes and aggregates between the hours of 06.00 to 18.30 Mondays to Fridays, 07.30 to 17.30 hours on Saturdays and 10.00 to 16.00 on Sundays and public holidays. | |
| LCC/2015/0084 | Primet Foundry, Greenfield Road, Colne | Change of use of part of the site from foundry to end of life vehicle storage, dismantling, depollution and authorised treatment facility (sr2011 no3) also vehicle maintenance, repairs, office and amenity facilities. | 150 |
| LCC/2015/0076 | Steel Point Staveley Road, Skelmersdale | Change of use of land from steel stockholders and associated storage to steel stockholders and associated storage including metal recycling. | 3,000 |
| LCC/2015/0026 | Unit 1, Station Yard Factory, Station Road, Rufford | Retrospective change of use of land and existing building from light industrial (class b1) to a mixed use for light industrial (class b1) and storage and distribution (class b8) uses and the recycling of non-hazardous waste plastics, and the proposed erection of a warehouse building for the storage and distribution of materials associated with the uses. | 10,000 |
| LCC/2015/0021 | Unit 9 St Lawrence Mill, Mill Street, Great Harwood | Change of use to end of life vehicle authorised treatment centre and car repairs. | 8,000 |
| LCC/2015/0014 | Sandons Farm, Sandy Lane, Adlington, Chorley | Extension to the area of phased extraction of sand and gravel and infilling with inert waste for restoration purposes, back to agriculture and conservation. | 68,000 |
| LCC/2015/0009 | Land West of Tomlinson Road, Tomlinson Road Industrial Estate, Leyland | Change of use to inert waste transfer and storage, construction of concrete track and loop for vehicles and plant manoeuvring, site office cabin, welfare cabin and weighbridge. | 75,000 |
| LCC/2014/0162 | Clifton Marsh Landfill Site, Preston New Road, Newton with Clifton | Variation of conditions 1 and 2b of permissions 05/09/0376 and 06/09/0395 to allow landfilling and land raising to be extended until 31 December 2035 and restored within 12 months of cessation of landfilling and land raising and to amend the final restored landform. | |
| 11/13/0264 | Whinney Hill Quarry and Landfill Site, Whinney Hill Road, Altham, Accrington | The extension of Whinney Hill Quarry (phases 2 to 4) and the restoration by means of partial infill with inert construction, demolition and excavation waste and ancillary activities. | 3,300,000 |

2016 Planning Permissions (1/4/2016 - 31/3/2017)

| Application Number | Location | Proposal | Capacity (Tonnes) |
|-----------------------|---|--|----------------------|
| LCC/2017/0031 | Unit 1a, Summit Works, Manchester Road, Burnley | Change Of Use from b2 industrial unit to a recycling facility, together with a new roller shutter door from the front access road/car park. | 1,000 |
| LCC/2017/0029 | Blackburn Waste Water Treatment Works, Cuerdale Lane, Samlesbury | New primary, secondary and tertiary treatment plant with new sludge treatment plant, extension of the waste water treatment works, ground reprofiling with surplus excavated material, and landscaping. | |
| LCC/2017/0014 | Salt Ayre, Salt Ayre Lane, Lancaster. | Variation of conditions 1 to allow continued use of the material recycling facility until 31 December 2022 with restoration no later than 31 December 2023 and condition 8 to allow for a scheme and programme for the restoration of the site to be submitted within 3 months of the cessation of use of the material recycling facility of permission LCC/2014/0006. | |
| LCC/2017/0013 | Salt Ayre, Salt Ayre Lane, Lancaster. | Variation of conditions 1 to allow continued use of the material recycling facility until 31 December 2022 with restoration no later than 31 December 2023 and condition 8 to allow for a scheme and programme for the restoration of the site to be submitted within 3 months of the cessation of use of the material recycling facility of permission LCC/2014/0005. | |
| LCC/2017/0008 | Unit 3 Simonswood Industrial Estate Off Stopgate Lane Simonswood Knowsley | Variation of condition 4 of permission 08/11/1283 to also permit the storage and blending of soils, sand/minerals and organic compost. | 195,000 |
| LCC/2017/0007 | Tower House, Stopgate Lane, Simonswood | Extension to existing portal framed shed to house 4 no biomass boilers with associated fuel silos and drying floor | 5,500 |
| LCC/2017/0003 | Simonswood Moss, North Perimeter Road, Knowsley Industrial Park, Kirkby | Change of use from composting storage to green waste composting within existing operational area. | 150,000 |
| LCC/2016/0094 | Blackburn Waste Water Treatment Works, Cuerdale Lane, Samlesbury. | Biomethane process plant to purify the biogas resulting from the sludge treatment process including the erection of kiosks and stacks. | 24 |

| LCC/2016/0084 | Foggs Farm, Hobbs Lane, Claughton On Brock. | Change of use of existing buildings and land to use for the production of agricultural bedding materials from imported waste paper products including installation of drying equipment and biomass boiler, installation of flue and weighbridge, erection of new storage building, formation of hard standing, access alterations and siting of two portacabin buildings for offices / rest rooms and toilet / shower block. | 12,500 |
|---------------|---|--|--------|
| LCC/2016/0079 | D6B, Red Scar Industrial Estate, Longridge Road, Preston | Change of use to recycling facility including crushing and screening of aggregate waste materials, construction of storage bays and container units for use as site office and lock up facilities. | 78,000 |
| LCC/2016/0076 | Primet Works, Greenfield Road, Colne | Change of use from engineering to vehicle storage, vehicle dismantle, vehicle depollution and authorised treatment facility. | 150 |
| LCC/2016/0071 | Wyreside Farm, Rawcliffe Road, St Michaels On Wyre | | |
| LCC/2016/0061 | Dunald Mill Quarry, Long Dales Lane, Nether Kellet. | Variation of condition 1 of planning permission 01/06/1004 to permit the use of the existing batching plant until 21 February 2022. | |
| LCC/2016/0052 | Halton East Waste Water Treatment Works, Dennybeck Lane, Halton | Change of use of land to waste water treatment and erection of a control kiosk. | |
| LCC/2016/0035 | Lydiate Lane Sand Quarry, Lydiate Lane, Farington, Leyland. | Variation of condition 1 of permission 07/11/0739 to allow the development to continue until 01 June 2031 and variation of condition 26 of permission 07/11/0739 to allow site operations from 06.30am Mondays to Fridays, in relation to the extraction of sand and restoration to agricultural land by the importation of waste. | |
| CRT/2016/0042 | Recycling Lives, Longridge Road, Preston | Application for lawful development certificate for an existing use of a pre-shredder to continue metal and waste recycling. | |

2017 Planning Permissions (1/4/2017 - 31/3/2018)

| Application Number | Location | Proposal | Capacity (Tonnes/cubic meters) |
|--------------------|---|--|-----------------------------------|
| LCC/2017/0007 | Tower House, Stopgate Lane, Simonswood | Extension to existing portal framed shed to house 4 no biomass boilers with associated fuel silos and drying floor. | 5,500 tonnes |
| LCC/2016/0091 | Blackpool Skip Hire, Beacon Road ,Poulton-Le-Fylde | Erection of building and installation of biomass boiler together with the erection of an 11m external exhaust stack. | 2,000 tonnes |
| LCC/2016/0059 | Sandons Farm, Sandy Lane, Adlington, Chorley | Extension to the area of phased extraction of sand, gravel and clay, followed by infilling with inert waste for restoration purposes, back to agriculture, woodland, and nature conservation including a 5m high screen bund. | 75,000 m ³ |
| LCC/2017/0003 | Simonswood Moss, North Perimeter Road, Knowsley Industrial Park, Kirkby | Change of use from composting storage to green waste composting within existing operational area. | 35,000 tonnes |
| LCC/2017/0037 | Unit 10 Fairfield House, Fairfield Street, Accrington | Change of use to vehicle dismantle, vehicle depollution and authorised treatment facility. | 150 tonnes |
| LCC/2017/0050 | D13 And D14 Redscar Industrial Estate, Longridge Road, Preston | Extension to existing transfer station and relocation of the weighbridge. | 120,000 tonnes |
| LCC/2017/0055 | Units 116 To 118, Clydesdale Place, Moss Side Industrial Estate, Leyland | Change of use of unit 116 to waste processing and storage facility including new canopy, development of external tank farm (16 tanks), proposed new building on unit 118, raising of roof height on unit 117 and relocation and consolidation of car parking spaces. | |
| LCC/2017/0073 | D16 Red Scar Industrial Estate, Longridge Road, Preston | Change Of Use of unit from a depot for waste collection vehicles and an associated office to a waste transfer station for the transfer of commercial and industrial waste oils and solvents and cleaning products, and the erection of an associated portal framed, steel clad building. | 45 tonnes |

2018 Planning Permissions (1/4/2018 - 31/3/2019)

| Application Number | Location | Proposal | Capacity permitted | Туре | |
|-----------------------|---|--|----------------------|-------------------------------------|----------------------------------|
| LCC/2018/0050 | Tower House, Stopgate Lane, Simonswood | Erection of a new wash plant facility for processing of inert waste materials to produce recycled aggregates | 100,000 | CDE washing screening | new |
| LCC/2018/0032 | Field Between the A683 And The B6480 Hornby | Importation of waste material to restore water logged hollow created by collapsed drain and highway surface water run off and restoration of site to agricultural grazing with rebuilding of drain. | 4,800 | inert deposit to land | new |
| LCC/2018/0019 | Westby Landfill Site, Annas Road, Westby With Plumpton | Variation of condition 1 of permission 05/09/0152 to allow the period of landfill/recycling/waste transfer operations to continue to 1 June 2028 | - | landfill and CDE CI recycling | time extension to 1/6/2028 |
| LCC/2017/0095 | Land at Little Quarry, Hill Top Lane, Whittle-Le- Woods | Importation of soils to meet stability requirements for approved residential development and cutting back of rock outcrop to provide a stable landform | 56,000m ³ | soils | additional |

2019 Planning Permissions 1/4/2019 - 31/3/2020

| Application Number | Location | Proposal | Capacity permitted | Туре | |
|-----------------------|--|---|----------------------|------------------------------------|-----|
| LCC/2019/0054 | The Laurels At Charnock, Charnock Richard Golf Course , Preston Road, Charnock Richard | Remodelling of Charnock Richard golf course incorporating the reconfiguration of 9 holes and localised raising of levels using imported inert materials. | 26,742m ³ | Recovery - deposit to land | New |
| LCC/2019/0055 | Land at Winmara, Lancaster New Road, Cabus | Change of use of buildings to create a metal transfer station (sui generis) and ancillary office. | 500 | Transfer/storage | New |
| LCC/2019/0029 | Land at Red Scar Industrial Estate | Energy recovery facility (ERF) fuelled by non-hazardous household, commercial and industrial waste and refuse derived fuel incorporating erf main building, air cooled condensers, weighbridges and gatehouse, site roads, landscaping including bunds, car parking, surface water swale and wetland, electricity sub-station building and switchyard, pump house, fire water storage tanks, other ancillary plant and equipment, fencing and site security, realignment of existing roadway and drainage ditch through the site, underground power cable network, temporary construction compound. | 395,000 | Recovery - Energy from waste | New |
| LCC/2019/0021 | Imperial Road, Heysham | The development of an energy recovery facility comprising: the erection and operation of an energy from waste building including offices, workshop and visitor/education facilities; air cooled condensers; internal access roads; car, cycle and coach parking; perimeter fencing; electricity sub-stations; weighbridges; weighbridge office; contractors office; water and diesel tanks; lighting; heat pipes; hardstandings; earthworks; landscaping and other ancillary infrastructure. | 330,000 | Recovery – Energy from waste | New |

| 10/19/0495 Suez Recycling and Recovery UK Ltd Low Eccleshill Road Eccleshill Darwen BB 0RP | Demolition of existing waste transfer and materials recycling buildings and construction of an energy from waste facility (EFW) with ancillary infrastructure and landscaping. | 500,000 | Recovery – energy from waste | New, demolition of existing transfer station |
|---|---|---------|------------------------------------|--|
|---|---|---------|------------------------------------|--|

2020 Planning Permissions (01/04/2020 – 31/03/2021)

| Application Number | Location | Proposal | Capacity permitted | Туре |
|-----------------------|--|---|-----------------------|---|
| LCC/2020/0053 | Unit 21-22 Roman Way Longridge Road Preston | Change Of Use of land and buildings to a sui generis waste recycling use for the recycling and storage of waste electronic and electrical equipment plastic. | 25,000 | wee plastic separation dismantling treatment |
| LCC/2020/0040 | Thomas Graham And Sons - Warehouse 2, Northgate Business Park, Middlegate, White Lund Industrial Estate, Morecambe | Retrospective application for a waste transfer station for offensive waste - mainly non- clinical hygiene waste. | 12 | nonclinical hygiene |
| LCC/2020/0029 | Former Hanson PLC Site, Whitegate, White Lund Industrial Estate | Change of Use of land to a waste transfer station as an extension to the existing waste management site/ waste transfer station and skip business. | 75,000 | CDE recycling |

2021 Planning Permissions (01/04/2021 – 31/03/2022)

| Application Number | Location | Proposal | Capacity permitted | Туре | |
|--------------------|---|--|-----------------------|---|--|
| LCC/2021/0045 | 410 Southport Road, Scarisbrick | Retrospective change of use of haulage yard to waste recycling (skips) | 15,000 T | Sorting of non-hazar transfer to other was | |
| LCC/2019/0040 | Ellel Crag Quarry, Bay Horse Road, Ellel, Lancaster | Variation of condition 1 of planning permission 01/08/0629 to amend the time scale for the completion of landfilling of Ellel Crag Quarry from 30 June 2023 to 30 June 2038, with the whole of the site to be finally restored by 30 June 2039, or within 12 months from the cessation of landfilling operations, whichever is the sooner. | 0 | N/A | Variation of condition - extension of time - no change to quantities |
| LCC/2019/0030 | Ellel Crag Quarry, Bay Horse Road, Ellel, Lancaster | Proposed eastern lateral extension to the existing gritstone and shale quarry followed by infilling of the excavation with imported inert waste to be completed by the 30 June 2038, together with the rebuilding and extension of the derelict farmhouse for use as site office accommodation, with the whole of the site to be finally restored by 30 June 2039, or within 12 months from the cessation of landfilling operations, whichever is the sooner. | 1,672,713 m3 | N/A | Inert landfill |

Appendix 2: Minerals Planning Applications

| Application | Location | Proposal | Decision | Financial | Capacity |
|---------------|--|---|----------|------------|------------|
| Number | | | type | Year | (Tonnes) |
| | | | | Determined | |
| 06/07/1197 | Bradleys Sand Pit, Lightfoot Green Lane, Fulwood, Preston | Extension of existing quarry to allow the extraction of sand and gravel over a period of 12 years. | Granted | 2008/09 | 700,000 |
| 14/10/0324 | Tong Farm, Tong Lane, Bacup | Retrospective application for mineral working and the importation of soil/subsoil for the purposes of restoration. | Granted | 2010/11 | 755,000 |
| 03/12/0940 | Lanehead Quarry, Ribblesdale Works, Clitheroe | Variation of Condition 13 of planning permissions 03/96/0772 03/96/0773 03/96/0774 to allow part of Lanehead Quarry to be deepened to minus 31 metres AOD (s106 signed 2019). | Granted | 2013/14 | 10,000,000 |
| LCC/2014/0055 | Tong Farm, Tong Lane, Bacup | Extension to quarry and restoration by means of infill with inert construction, demolition and excavation waste, the sorting, screening and export of recyclable material, the consolidation of existing permissions and the revisions of approved working and restoration schemes. | Granted | 2014/15 | |
| LCC/2014/0170 | Brinscall Quarry, Twist Moor Lane, Withnell, Chorley | Extension for approx. 1.16 million tonnes to provide for a local need for building stone and aggregates (2015). | Granted | 2015/16 | 1,160,000 |
| LCC/2015/0014 | Sandons Farm, Sandy Lane, Adlington, Chorley | Extension to the area of phased extraction of sand and gravel and infilling with inert waste for restoration purposes, back to agriculture and conservation. | Granted | 2015/16 | 68,000 |
| LCC/2015/0069 | Clayton Hall Landfill Site, | Revised working scheme including amended levels and extension of the mineral extraction and landfill areas. | Granted | 2016/17 | 120,000 |

| | Dawson Lane, Whittle-le-Woods | | | | |
|---------------|--|---|---------|---------|--|
| LCC/2016/0059 | Sandsons Farm, Sandy Lane, Adlington, Chorley | Extension to the area of phased extraction of sand, gravel and clay, followed by infilling with inert waste for restoration purposes back to agriculture, woodland and nature conservation. | Granted | 2016/17 | 75,500m ³ |
| LCC/2016/0035 | Lydiate Land Sand Quarry, Lydiate Lane, Farington, Leyland | Variation of Condition 1 of permission 07/11/0739 to allow the development to continue until 1/6/2031 and variation of condition 26 of permission 07/11/0739 to allow site operations from 6:30am Monday-Friday in relation to the extraction of sand and restoration to agricultural land by the importance of waste. | Granted | 2016/17 | |
| LCC/2017/0040 | Tarnacre Quarry, Tarnacre Lane, St Michaels on Wyre | Application for the variation of conditions 1 and 2 of | Granted | 2018/19 | |
| 14/13/0515 | Hutchbank Quarry, Haslingden | Application for determination of conditions for permission 14/94/0355 (as amended by 14/95/0506) for the winning and working of minerals. | Granted | 2018/19 | |
| LCC/2018/0044 | Claughton Manor Brickworks, Hornby Rd, Claughton | Variation of condition 1 of planning permission 1/88/955 to extend the duration of the brick manufacturing operations 31 December 2036 with restoration of the site by 31 December 2037. | Granted | 2019/20 | |
| LCC/2020/0018 | Tong Quarry, Tong Lane, Bacup | Extension of quarry with restoration by means of infill with inert construction demolition and excavation waste together with ancillary activities, and the consolidation of existing planning permission. | Granted | 2020/21 | 1,000,000 tonnes sandstone 270,000 tonnes fireclay 580,000m ³ void for inert waste |

| LCC/2019/0030 | Ellel Crag Quarry, Bay Horse Road, Ellel, Lancaster | Proposed eastern lateral extension to the existing gritstone and shale quarry followed by infilling of the excavation with imported inert waste to be completed by the 30 June 2038, together with the rebuilding and extension of the derelict farmhouse for use as site office accommodation, with the whole of the site to be finally restored by 30 June 2039, or within 12 months from the cessation of landfilling operations, whichever is the sooner. | Granted | 2020/21 | 1,790,000T This is an extension to the east of the existing cut and the materials to be used for processing for sand and also shales for brick making. |
|---------------|--|---|---------|---------|--|
| LCC/2019/0041 | Ellel Crag Quarry, Bay Horse Road, Ellel, Lancaster | Variation of condition 1 of planning permission LCC/2016/0001 to amend the time scale for the inert waste transfer and recycling operations, and the wood shredding/chipping operations, from 30 June 2023 to 30 June 2038 or within 6 months of completion of the landfilling activities at Ellel Crag quarry, whichever is the earlier, with restoration of the site within a further 12 months | Granted | 2020/21 | Variation of condition - extension of time - site restoration |
| LCC/2020/0073 | Catlow East Quarry Catlow Fold Farm Southfield Lane Nelson | Planning application to vary condition 1 of planning permission 13/12/0585 to extend the period of time to process stone and restore the site to 31/12/2028 | Granted | 2021/22 | |

